
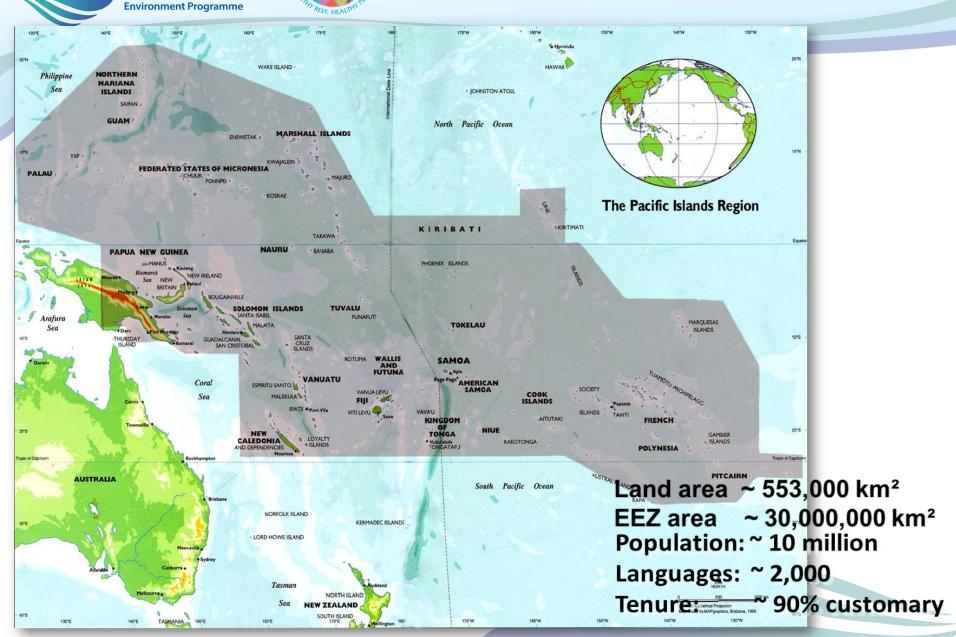


Pacific Islands Protected Areas Regional Support Mechanism

Paddling the canoe in the one direction



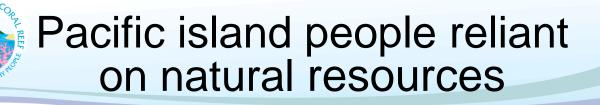
#### The Pacific Islands Region



REE

SPRFP

Secretariat of the Pacific Regional





**SPREP** 

Secretariat of the Pacific Regional Environment Programme









70-80% of the catch from inshore fisheries is used for subsistence purposes



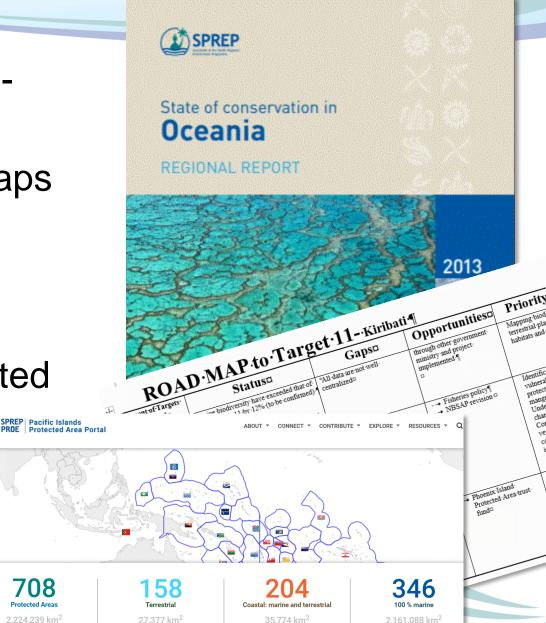
## Challenges

- Political willingness
- Fragmented coordination
- Complex land tenure
- Insufficient baseline information
- Lack of knowledge and awareness of the value of biodiversity
- Protected area declaration and financing
- Low capacity
- Inadequate policy and regulatory framework



## **Current Status**

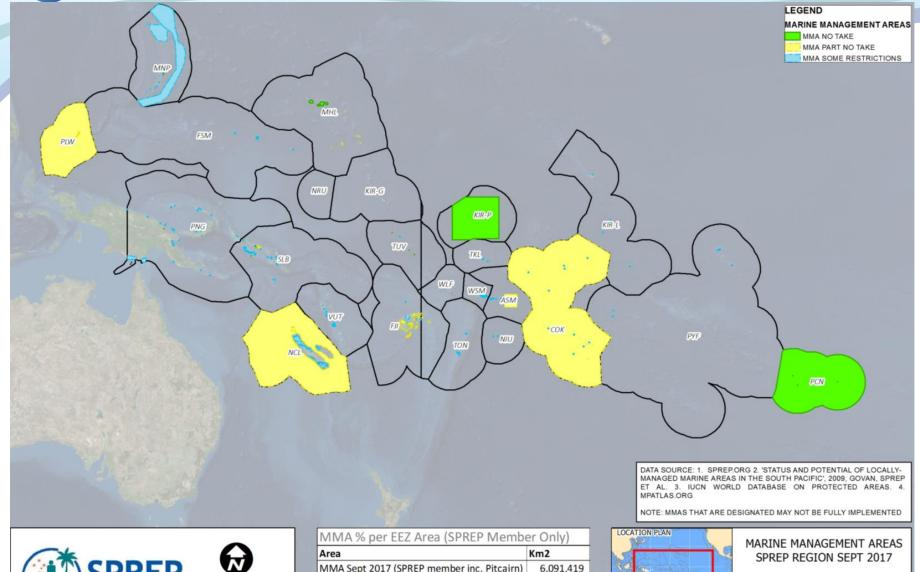
- State of Conservation-Oceania 2013
- CBD Country Roadmaps 2016
- World Database on Protected Areas
- Pacific Islands Protected
  Areas Portal
- BIOPAMA Pacific inception workshop, 2018



#### SPREP Secretariat of the Pacific Regional

Environment Programme				
Elements of Target 11	Details	Status	Status narrative	
Quantitative targets	Terrestrial protected areas on WDPA	<b>0</b>	5% of land area protected (WDPA)	
	Marine protected areas on WDPA	<b>G</b>	22% of marine areas protected (WDPA). Target achieved regionally but not nationally	
Ecological representation	Endemic or near endemic terrestrial and marine ecoregions protected	<b>3</b>	Marine: 9 of 22 endemic/near endemic ecoregions have 10% protection Terrestrial: 5 of 27 endemic/near endemic ecoregions have 17% protection	
Areas important for biodiversity	Protected area coverage of Key Biodiversity Areas	<b>0</b>	20% of KBAs covered by protected areas	
Management Effectiveness	Effectiveness of protected and conserved areas	<b>0</b>	Majority of countries have not completed, or not reported, Management Effectiveness Assessments	
Governance and equity	Sites with governance type	<b>0</b>	22% 'unreported' governance	

#### OF THE CORRECT Marine managed areas



Kilometers at A3

Secretariat of the Pacific Region

**Environment Programme** 

1.380

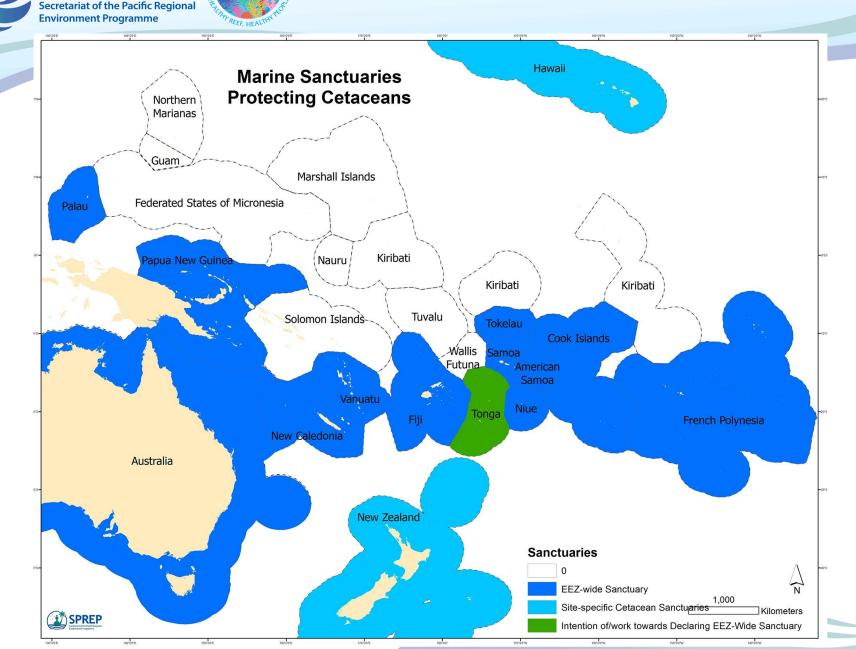
SPREP

Secretariat of the Pacific Regional **Environment Programme** 

IVIIVIA % per EEZ Area (SPREP IVIEmb	er Only)
Area	Km2
MMA Sept 2017 (SPREP member inc. Pitcairn)	6,091,419
EEZ Area (SPREP member inc. Pitcairn)	30,413,800
	200/



## Marine sanctuaries

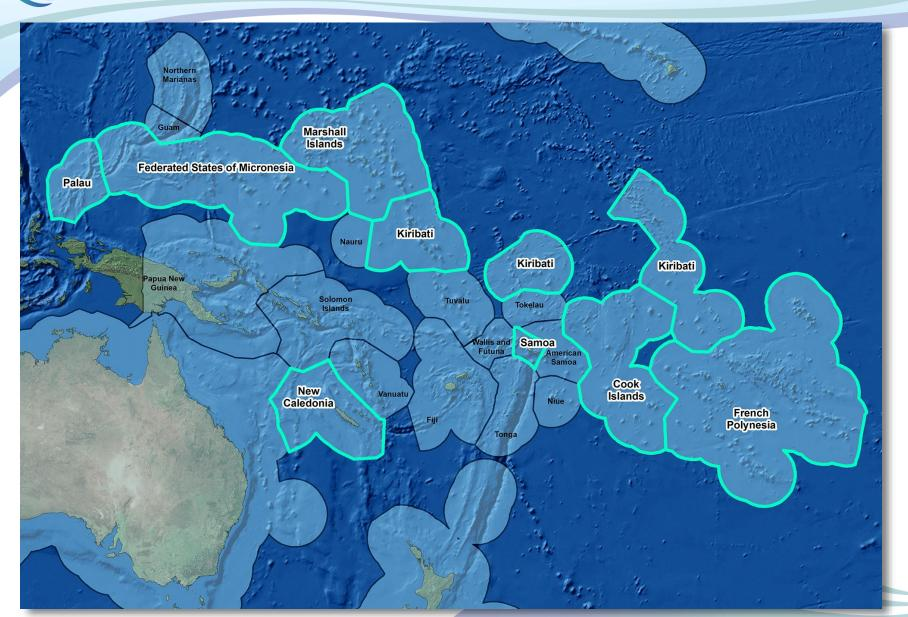


R OF THE COR

FD



## Shark sanctuaries



# SPREP Country commitments

- Marine area protection could increase to >40% coverage with all commitments
- Small terrestrial commitments

Environment Programme





# Gaps and opportunities

- Systematic collection and updating of data
- 'Unreported' governance status
- Capturing 'other effective conservation measures'
- Management Effectiveness Assessments

# The Pacific – voyaging in the same direction \*

# Regional coordination

- Pacific Island Roundtable for Nature Conservation
- Protected Areas Working Group

Secretariat of the Pacific Regional Environment Programme



Pacific Islands Roundtable for Nature Conservation





Nature Conservation

and Protected Areas

in the Pacific Islands Region

Natural Solutions: Building resilience for a changing Pacific

SPRFP

Framework for Nature Conservation and Protected Areas in the Pacific Islands Region (2014 – 2020)

- Regional strategy to achieve NBSAPs, Regional Priorities and Global Aichi Targets
  - Goal: Protect and preserve the rich natural and cultural heritage of the Pacific Islands for the benefit of people of the Pacific and the world.



## Protected Areas Working Group

- Instrumental in supporting countries to develop Roadmaps for Aichi Targets 11 & 12
- Pacific Islands Action Plan for Aichi Target 11, 2018





### Pacific Islands Action Plan for Aichi Target 11



Aichi Target 11

GLOBAL

<section-header>

Framework for Nature Conservation and Protected Areas

REGIONAL



Protected Areas Working Group Action Plan

NATIONAL



## Protected Areas Programme

- Pacific Islands Protected Area Portal
- Technical support and capacity building
- Partnerships, coordination and networking
- Advocacy, outreach and strategic communication
- Project management and implementation

Achieving Aichi Target 11 with SPREP Protected Areas in the Pacific islands region





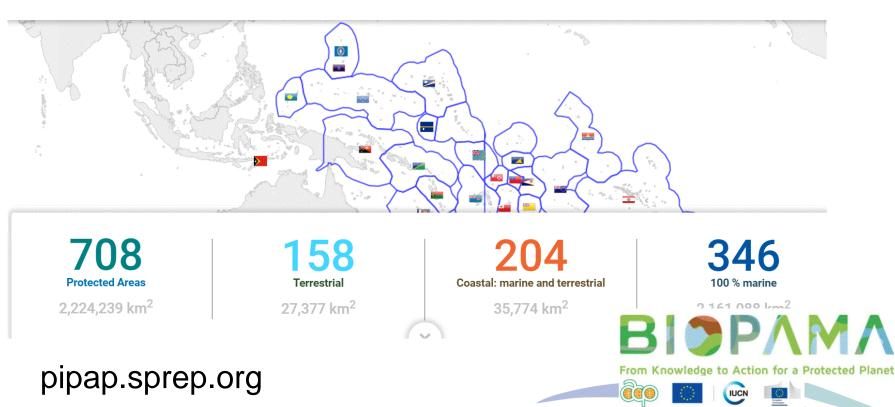
## Protected Areas Programme

#### Pacific Islands Protected Area Portal



ABOUT T CONNECT T CONTRIBUTE T EXPLORE T RESOURCES T Q

An initiative of the ACP Group of States financed by the European Union's 11th EDF






## Protected Areas Programme

## TECHNICAL SUPPORT

- Marine Spatial Planning
- Invasive Species management
- Ecosystem based adaptation
- Biodiversity assessments
- Protected Area Management Effectiveness
- MEA implementation and reporting





## Protected Area Programmes - Projects

From Knowledge to Action for a Protected Planet

ΒΙΟΡΛΜΛ





An initiative of the ACP Group of States financed by the European Union's 11th EDF



Marine and Coastal Biodiversity Management in Pacific Island Countries



The **PNG-METT** A method for assessing effectiveness

in Papua New Guinea's protected areas

AUGUST 201



Achieving Aichi Target 11 with SPREP Protected Areas in the Pacific islands region





#### 10<sup>th</sup> Pacific Islands Nature Conference New Caledonia, 20-24<sup>th</sup> April 2020



#### Integral part of the regions voyage to 2020, and beyond

**Stuart Chape** 

## Thank you

**Stuart Chape** 

2