

# October 14, 2014

# Living In Harmony With Nature ~ The Challenge For Toyooka City ~

### Deputy mayor of Toyooka City, Japan Tsuyoshi MANO





# October 14, 2014

# Mayor of Toyooka City, Japan Muneharu NAKAGAI



# Pyeongchang



Photo: Fuji Kougeisha

the state

FIG







#### The Maruyama River

#### October 20, 2004, Typhoon No.23







# Captive 95

# Mild 83

The first chick was hatched in 1989

# Aims of returning storks into the wild

1) Keeping promise to storks

2) Contribution to the preservation of wildlife


3) Creation of a rich environment in which even storks can live



Hyogo Prefectural Homeland for the Oriental White Stork



#### Toyooka Municipal Ecomuseum Center for the Oriental White



#### Toyooka Municipal Ecomuseum Center for the Oriental White

# Paddy field biotope 12ha



# Maintaining water during the winter



189.3ha

# Fish ladder to paddy fields | 110 sites



# Stork-Friendly Farming 292.7ha

# Wetland restoration around rivers by the Ministry of Public works 57ha

# September 24, 2005,

The star The



#### September 24, 2005



## The Maruyama River



Hinoso island in 2002 (Wetland restoration around rivers)

#### The Maruyama River

## $1 6 h a \rightarrow 8 h a$

Hinoso island in 2007 (Wetland restoration around rivers)







Photo: Yuichi yuri

Photo : Hideo Arakawa







#### Kinosaki Hotspring


#### Sea of Japan



#### Maruyama River

TALABASAS.

#### Wetlandpark



1.14



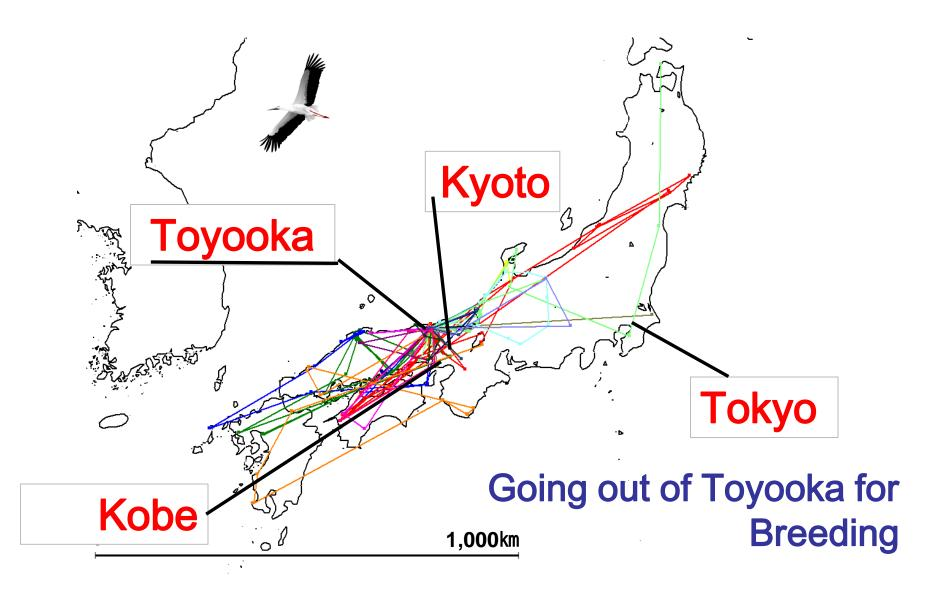


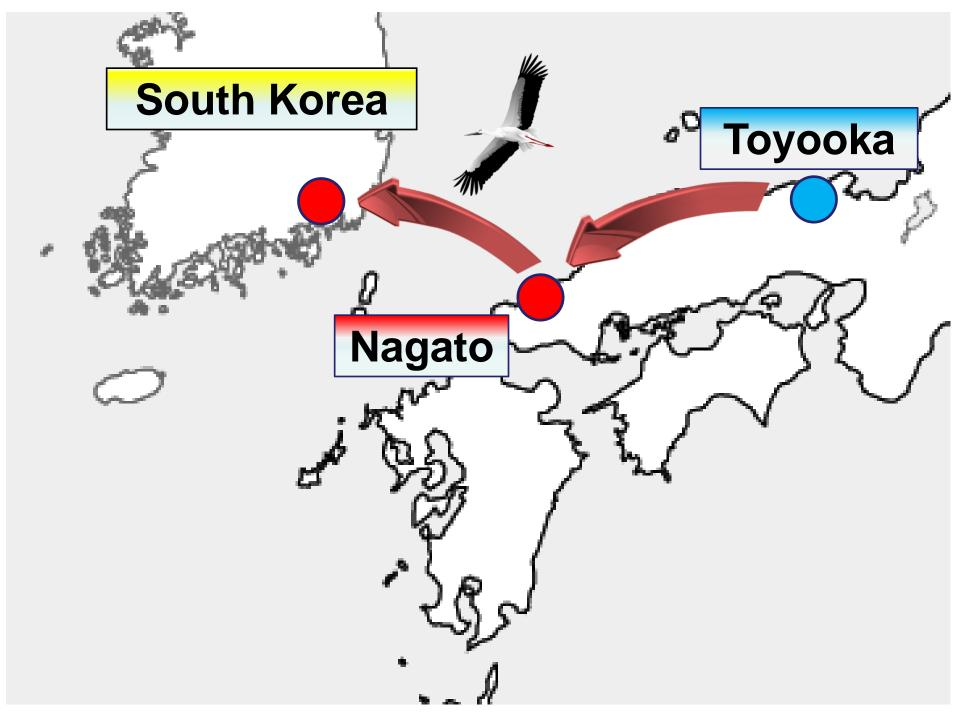






## **Moving range for Storks**





# We are now moving on to the next step · · ·

# Creating **Toyooka Eco-Valley** Sustainable cooperation between environment and economy.

## **Eco-friendly company**

1

K882K8

カネカン

#### A company producing solar cells

KANEKA SOLARTECH CORPORATION

a ref

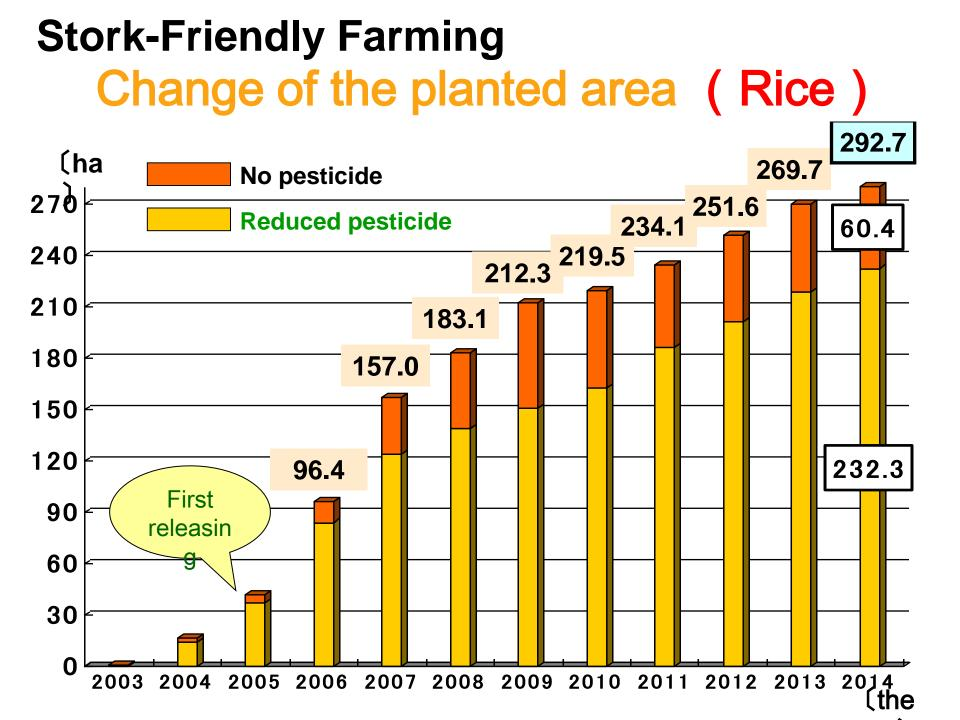




#### **Stork-Friendly Rice**

# **Stork-Friendly Rice**





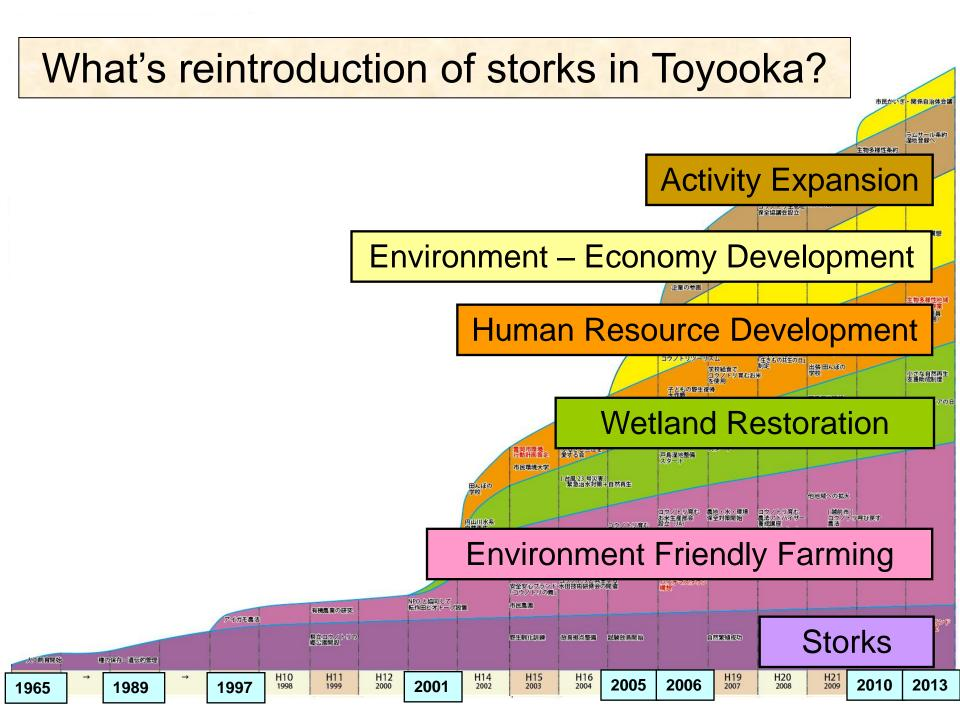












The Izushi River, 1960

Photo:Fuji Kougeisha




Photo: Kobe Newspapers


#### The Izushi River, October, 2007



## The Maruyama River, October, 2008



### Photo: Eiichi Hanaya The Maruyama River, October, 2009



Lower Maruyama River and the surrounding rice paddies